

Porirua City.

A 'coastal settlement'

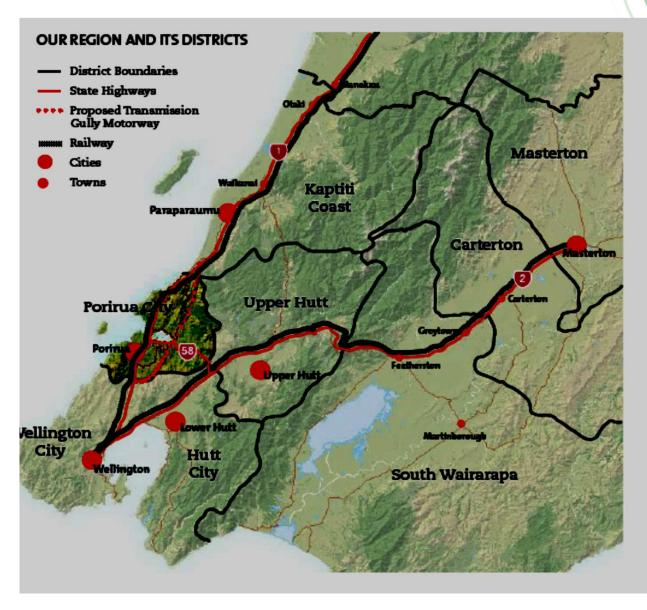
... ~18,000 homes.. ~54,100 residents (2014)



... a 'City of Villages'...



.. & part of the Greater Wellington Metro area



Population:

PORIRUA CITY COUNCIL

Wellington Region

~500,000

Porirua

~54,100 (2014)

Porirua's urban form and growth significantly influenced by ...

.... access and connection to Wellington...



.. ease of access to public transport ...









.... its Harbour....






... the sensitivity of this setting ...



... constraining hills and suitability to pasture farming ...



.. continued demand for suburban "Greenfield" development ..



... residential demand for coastal views ...



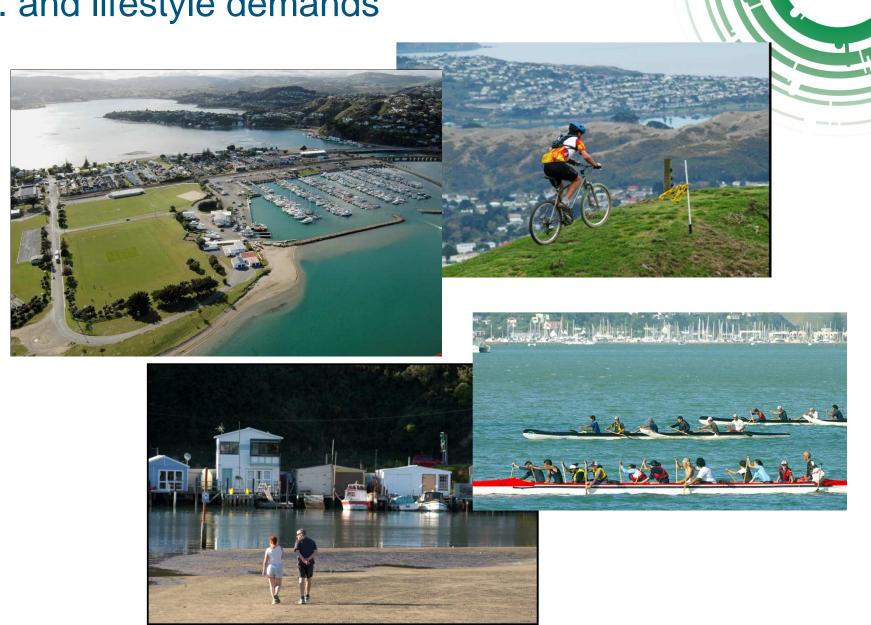


.. desire for harbour and coast access ...

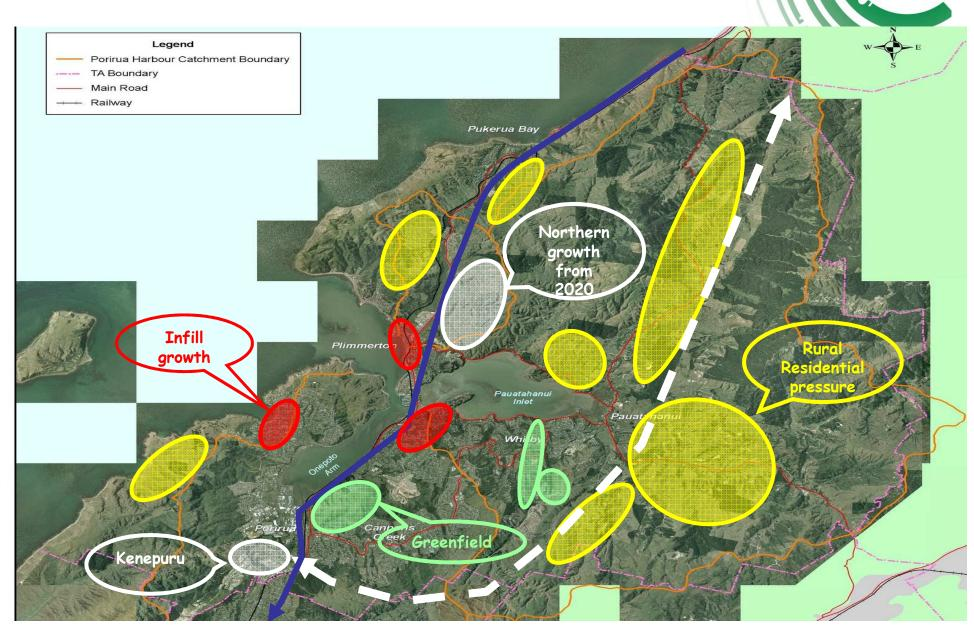




.. and lifestyle demands

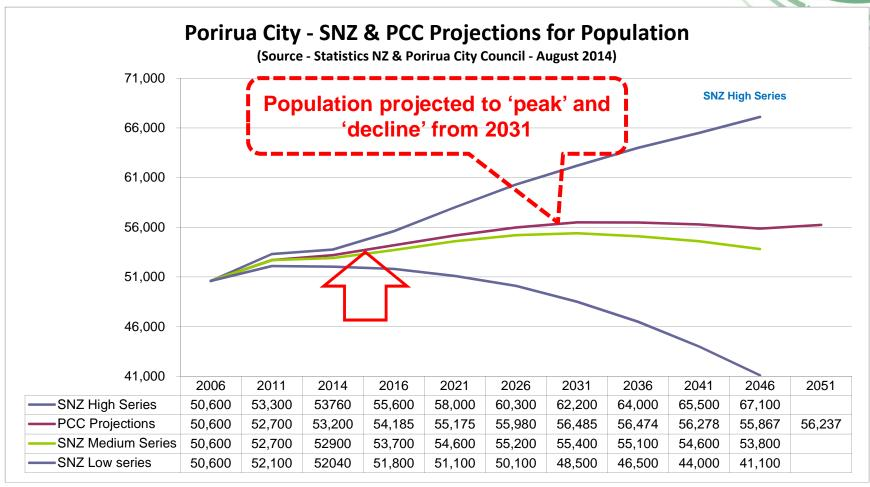


Key factors driving change include ...

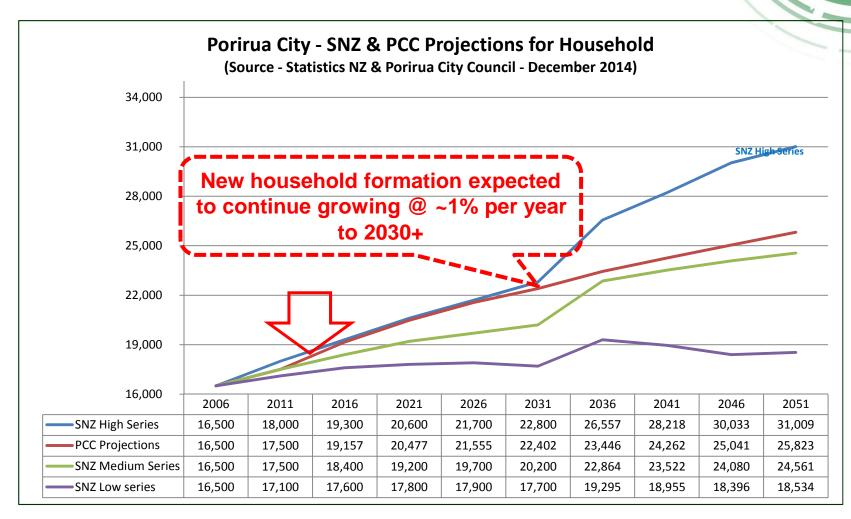


Porirua's population is expected to keep growing but will start to plateau ...





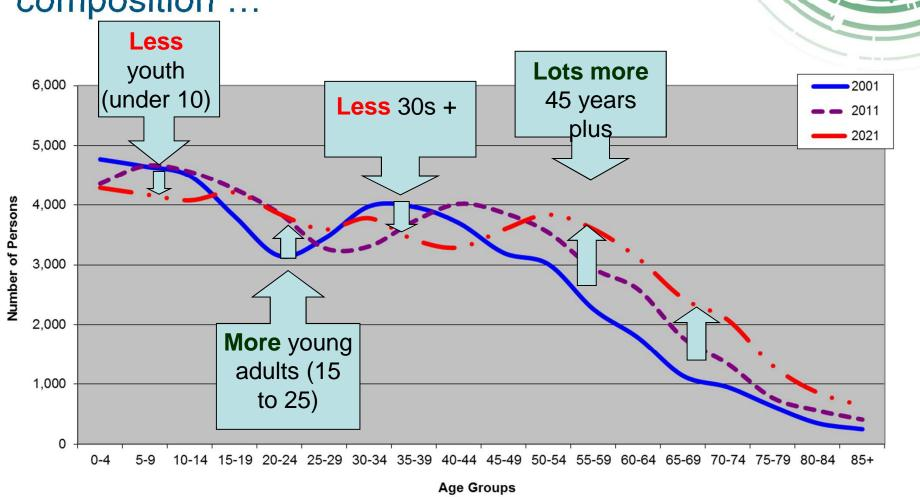
.. household growth expected to continue to exceed population growth ...



... due to an aging population...

... and continued changes in household

composition



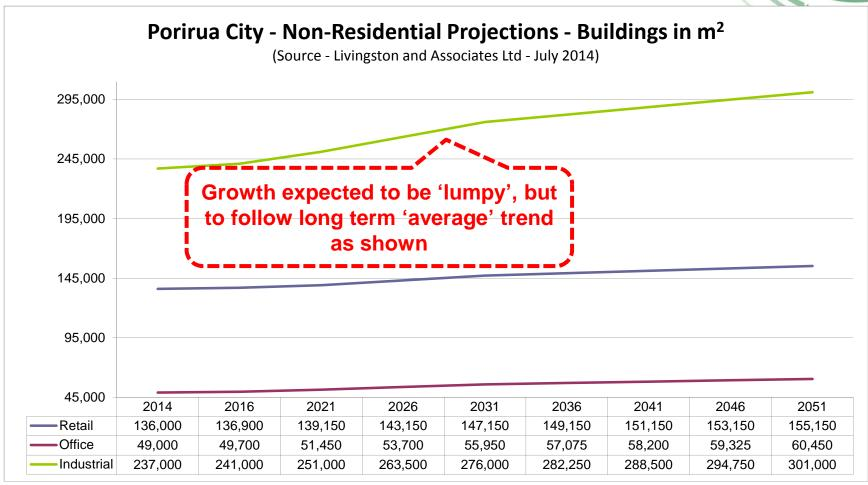
The challenge ... aligning housing development with housing need and choice...







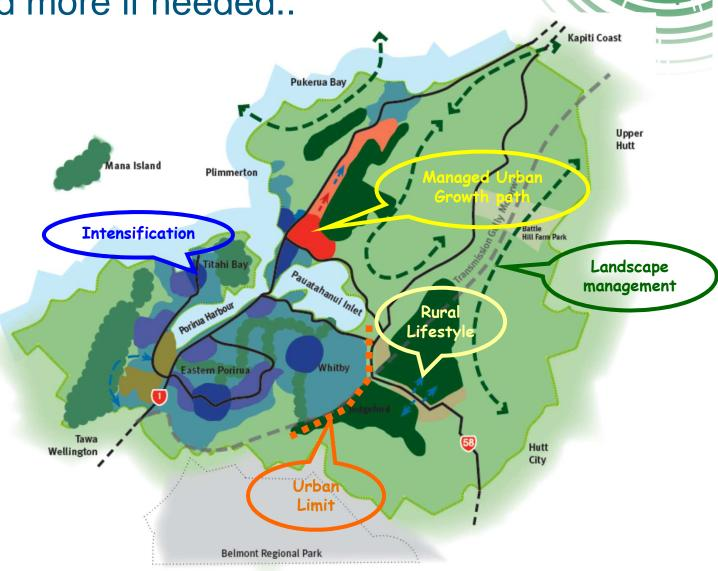




Porirua has a framework (2009) for the future .. designed to meet anticipated change, and more if needed..

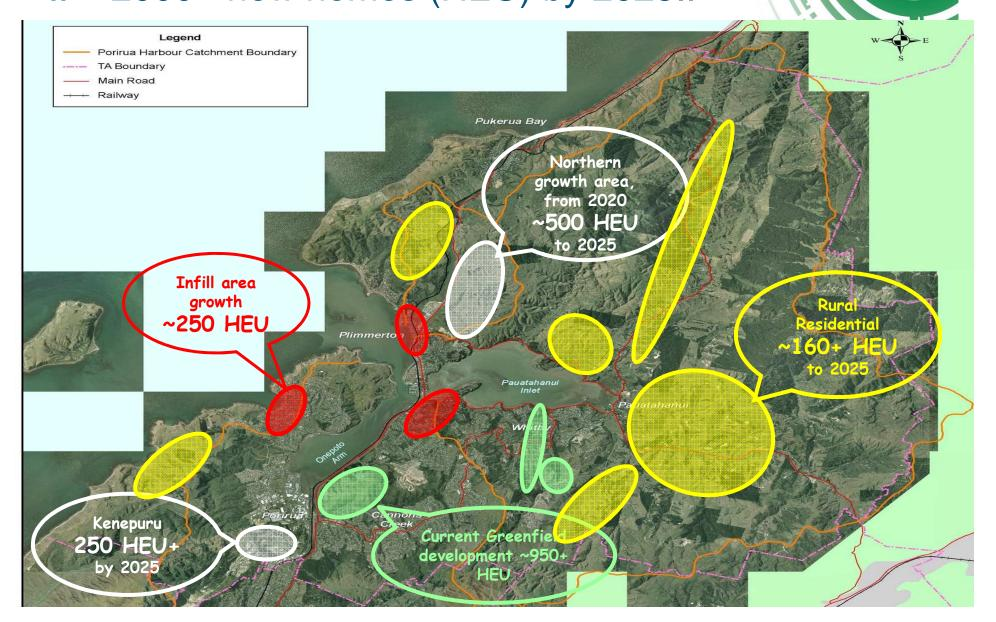
THE PORIRUA DEVELOPMENT FRAMEWORK MAP

- Urban zoned land
- Potential intensification areas
- Long-term potential intensification areas
- Potential urban growth area
- Long-term potential urban growth area
- Potential rural residential growth areas
- Potential industrial/business growth areas
- Possible long-term industrial/ business growth areas
- Green network
- Areas requiring further landscape sensitivity work
- Areas requiring future transport assessment
- Potential development path/movement



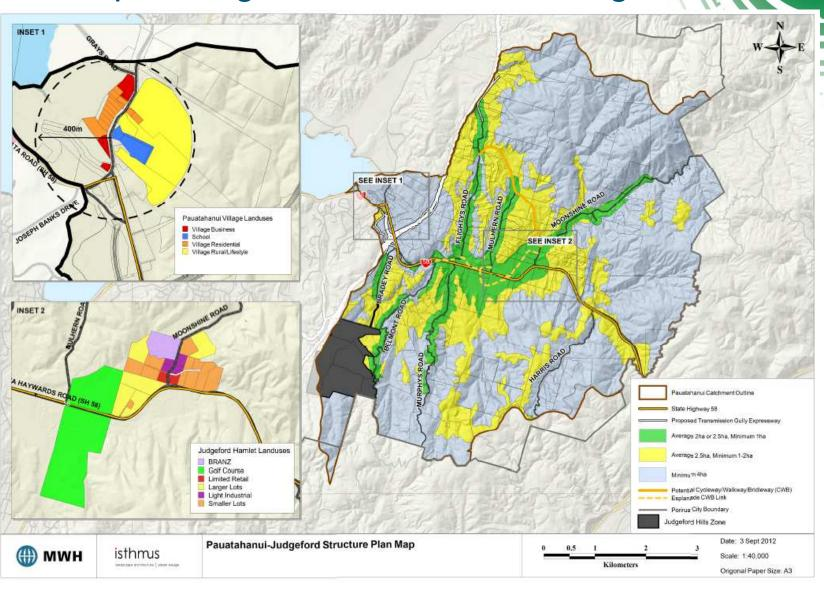
PORIRUA

Urban and rural change currently anticipated... ~ 2000+ new homes (HEU) by 2025...

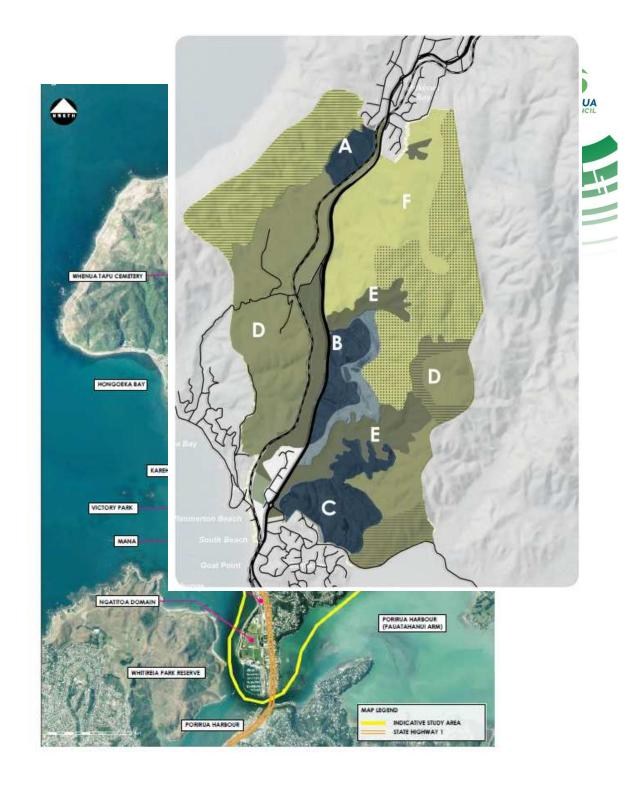


Some of this growth expected to be guided by structure planning. Pauatahanui / Judgeford.

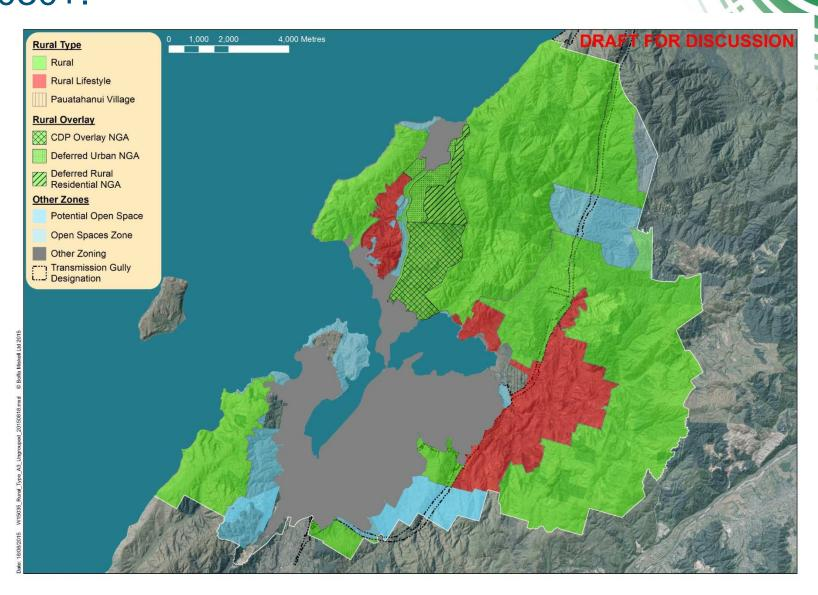
PORIRUA



... and northern growth area...



Porirua District Plan review currently being designed to align with this framework out to 2030+.



Longer term issue remains .. accommodating future business growth.. a matter for a future plan?



THE PORIRUA DEVELOPMENT FRAMEWORK MAP

- Urban zoned land
- Potential intensification areas
- Long-term potential intensification areas
- Potential urban growth area
- Long-term potential urban growth area
- Potential rural residential growth areas
- Potential industrial/business growth areas
- Possible long-term industrial/ business growth areas
- Green network
- → Areas requiring further landscape sensitivity work
- Areas requiring future transport assessment
- Potential development path/movement

